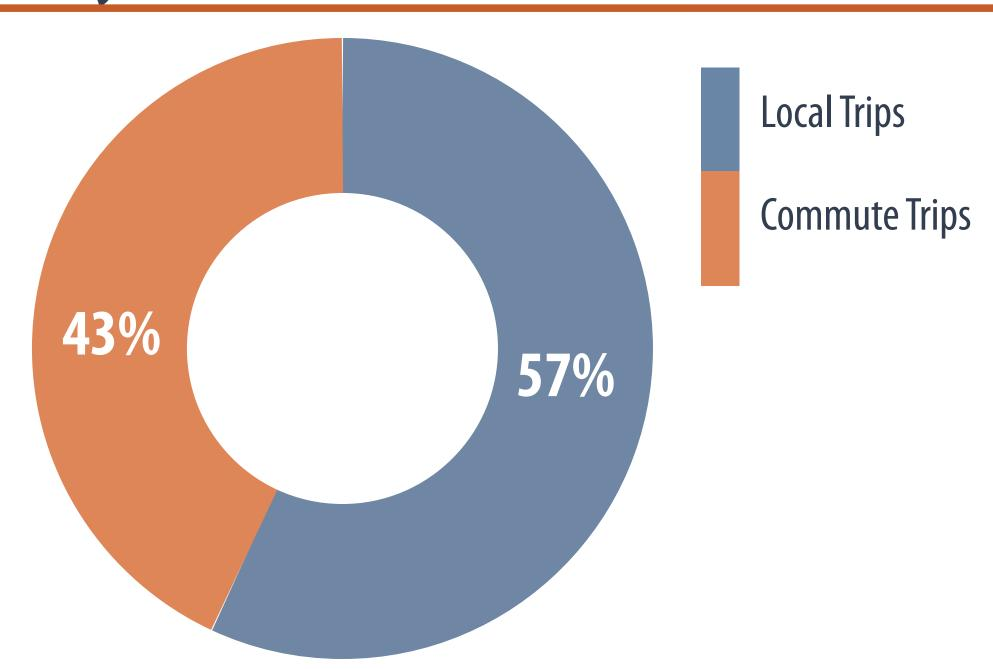
## Who are the users of Fair Oaks Blvd?

## **Daily Users of Fair Oaks Blvd**

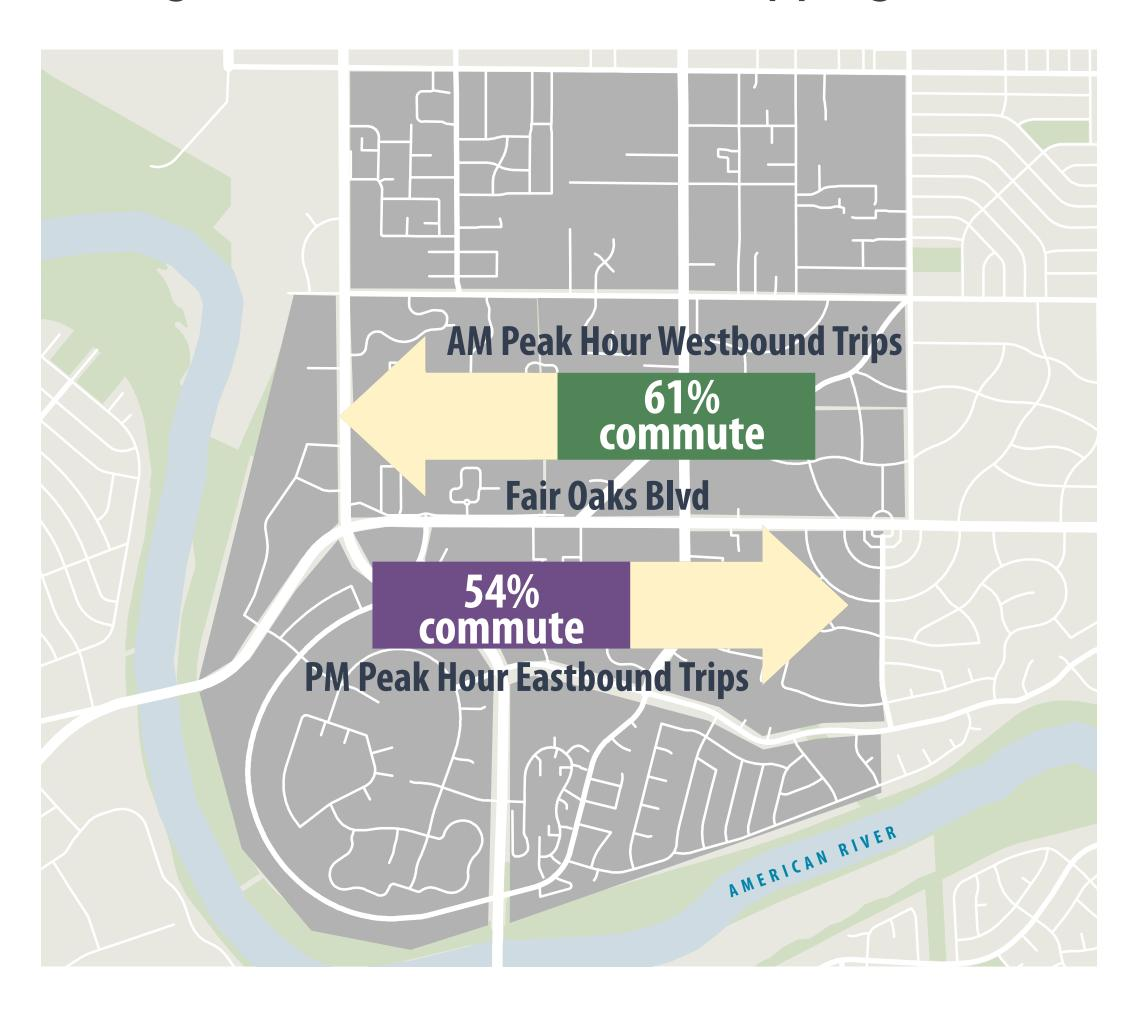


About **60**% of trips using Fair Oaks Boulevard are local and begin and end within ½ mile of the corridor.

About ½ of commute trips travel between downtown/south Sacramento and the region between I-80 and the American River.

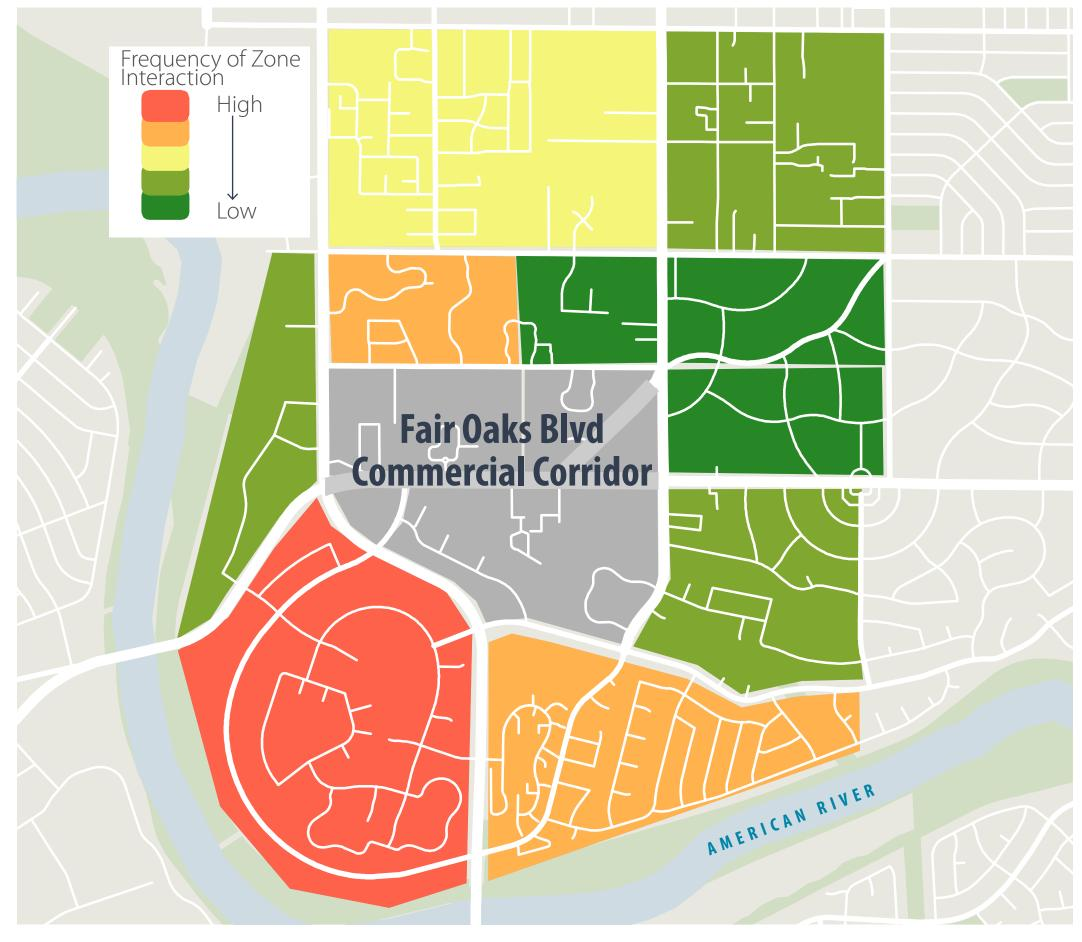
## **Commute Trips**

During the **peak hours**, Fair Oaks Boulevard serves mostly commute trips that travel through the corridor without stopping.



## **Local Trips**

During the **midday**, **2/3** of all trips on Fair Oaks Boulevard start or end locally.



Travel between downtown/south
Sacramento and the region between I-80
and the American river represents...

- 83% of westbound commute trips during the AM peak hour
- 63% of eastbound commute trips during the PM peak hour

High amount of interaction (red) indicates areas that would have the **highest** potential of benefitting from improved bicycle and pedestrian connectivity.