COUNTY OF SACRAMENTO BICYCLE ADVISORY COMMITTEE

Meeting Agenda

Department of Transportation | Videoconference

Online: https://zoom.us/j/98729158988?pwd=YkY1T3d3VXpjZ0EydlRabnZpTlYxdz09

Dial-in: +1 669 900 6833 US,,98729158988#,,,,*778340#

WEDNESDAY January 19, 2021 - 6:00 p.m.

Members of the public wishing to address the committee on any item not on the agenda may do so at the beginning of the meeting. We ask that members of the public request to speak and keep their remarks brief. Testimony will be limited to a total of ten (10) minutes.

1. Roll Call / Welcome and Introductions

Members: Thomas Cassera, Robert Goss, Sue Schooley, Jack Wursten, Dave Comerchero, Pat Perez

2. Public Comment on Non-agenda Topics

3. Review and Approve Meeting Minutes of December 15, 2021

Action Item

See attached for draft meeting minutes.

4. 50 Corridor Transportation Management Agency Programming

Review and Comment

Cheryl Croshere, Executive Director, 50 Corridor TMA, (916) 601-2317, execdirector@50corridor.com See attached presentation.

Estimated time: 10 min

5. Draft Annual Report from SacBAC to Board of Supervisors

Review and Comment

Mikki McDaniel, Senior Planner, SacDOT, (916) 875-4769, mcdanielm@saccounty.net Kiara Movido, Student Intern, SacDOT, (916) 874-3926, movidok@saccounty.net See attached presentation.

Estimated time: 10 min

6. Draft Active Transportation Plan (2022)

Review and Comment

Mikki McDaniel, Senior Planner, SacDOT, (916) 875-4769, mcdanielm@saccounty.net See attached plan.

Estimated time: 10 min

7. Informational Items

Final Meeting Minutes of November 3, 2021

8. Staff Updates and Reports Back

- SacBAC Arlete Hodel
- SacDOT Associate Planner
- SacBAC presentation topics
- 311 Photo Geolocation

The meeting facilities are accessible to persons with disabilities. Requests for documents in accessible formats, interpreting services, assistive listening devices, or other accommodations should be made through the County Disability Compliance Office at (916) 874-7642 or (916) 874-7647 (TTY/TDD), no later than five working days prior to the meeting.

9. Future Agenda Items

• Active Transportation Program Cycle 6 Project Candidates

10. Set Next Meeting Dates

a) Next SacBAC meeting: March 16, 2022

Online: https://zoom.us/j/98729158988?pwd=YkY1T3d3VXpjZ0EydlRabnZpTIYxdz09

Dial-in: +1 669 900 6833 US,,98729158988#,,,,*778340#

b) Adjourn SacBAC

COUNTY OF SACRAMENTO BICYCLE ADVISORY COMMITTEE DRAFT Meeting Minutes

Department of Transportation | Videoconference

Online: https://zoom.us/j/98729158988?pwd=YkY1T3d3VXpjZ0EydlRabnZpTlYxdz09

Dial-in: +1 669 900 6833 US,,98729158988#,,,,*778340#

WEDNESDAY December 15, 2021 - 6:00 p.m.

Members of the public wishing to address the committee on any item not on the agenda may do so at the beginning of the meeting. We ask that members of the public request to speak and keep their remarks brief. Testimony will be limited to a total of ten (10) minutes.

1. Roll Call / Welcome and Introductions

Members: Thomas Cassera, Robert Goss, Sue Schooley, Jack Wursten, Dave Comerchero, Pat Perez 6:05 p.m.

Present: Thomas Cassera, Robert Goss, Sue Schooley, Jack Wursten, Dave Comerchero, Pat Perez

Excused: None Unexcused: None

2. Public Comment on Non-agenda Topics

None

3. Review and Approve Meeting Minutes of November 3, 2021

Action Item

Motion: Approve meeting minutes of November 3, 2021 as is.

Action: Motion/Second: Comerchero/Wursten

Yes: Thomas Cassera, Robert Goss, Sue Schooley, Jack Wursten, Dave Comerchero, Pat Perez

No: None Abstain: None

4. American River Parkway Detours 2022-23

Review and Comment

Liz Bellas, Director of Regional Parks, (916) 875-5925, bellase@saccounty.net 6:08 p.m.

- Notifications about the detour should be posted about 2 weeks before construction begins. If the information is available sooner, an earlier notice will be given.
- The Rancho Outfall detour at El Manto starts on July 2022; detour on Ambassador will be needed for an approximate 3-4 months.
- Adding a mile marker to the map would be helpful—whether the map that was presented or other
 ones to be posted on social media—given people do not always know what side streets they are
 crossing.

The meeting facilities are accessible to persons with disabilities. Requests for documents in accessible formats, interpreting services, assistive listening devices, or other accommodations should be made through the County Disability Compliance Office at (916) 874-7642 or (916) 874-7647 (TTY/TDD), no later than five working days prior to the meeting.

- Consultant shared that they will be utilizing an application called, "Outer Spatial", through which QR codes could be scanned at points along the trail to get more location information.
- "Detour puts you back on the trail in 1.65 miles"—it would be helpful to have a notice such as this with the length of the detour included.
- Ensure that when the trail is closed and detours are established, construction begins shortly after. Make the duration of the trail closure as short as possible.

5. Hazel Avenue U.S. Highway 50 Interchange Project

Review and Comment

James Eslabon, Associate Civil Engineer, (916) 874-6743, eslabonj@saccounty.net Tim Stevens, Senior Civil Engineer, SacDOT, (916) 874-7281, stevensti@saccounty.nET 6:28 p.m.

- While the design phase is kicking off in early 2022, more time will be needed to finalize
 environmental documents, real estate acquisition, and acquiring ROW—this could take about 2
 years.
- Committee comment: From a cyclist perspective, crossing Folsom Blvd looks extremely challenging, since it requires making a hard right at the La Riviera exit. This would force one to almost fully dismount before they could cross to check traffic, and they would have to look over their shoulder. Would a diagonal design make more sense?
- The design goal of the pedestrian is to make crossing as short as possible, so riders come to a full stop in case drivers are not fully paying attention.
- Committee wants to ensure that the project team will look further into increasing bike and ped safety, and that the pre-final design will be brought back (in about a year) with enough time for changes to be made based on future input given. The following suggestions were made:
 - o Add a sign: "Caution: Bicycles crossing"
 - o Paint crossing green
 - Add a flashing beacon
- The speed limit for the bike lane on the jug handle area is estimated to be about 25-30 miles per hour. The intersection will be signalized, with video detection for bicyclists.
- At the Jug handle and left on Hazel onto Atlanta: Is there anything to make this intersection
 easier to cross for bicyclists? Committee members expressed concern about making that turn
 due to the size of the intersection and number of lanes to cross.
- At the jug handle and future Atlanta intersection, could the northeast and southeast corner connect? On the plan, this location is at the 10' TCE label. There is an opportunity to make this space a respite area, as most cyclists would better handle this with a 2 point crossing.
- Design is preliminary. Staff will look for ways to connect from the Nimbus parking lot to the Jedediah Smith Memorial Trail.
- Committee member also expressed a need for the terminus to have good connectivity to public streets.
- Coming from north of Folsom Blvd, getting to the light rail just became more complicated since one would have to go around the jug handle, by both car and bike. This may frustrate more people.
- It was clarified that the entire roadway will be elevated, as opposed to bikeway only.
- If the committee chooses to support the project, staff requests a letter of support for a future grant application.

6. Informational Items

• Final Meeting Minutes of September 15, 2021

7. Staff Updates and Reports Back

- Fair Oaks Mobility Phase 2 Report Back (Melissa Wright, Principal Civil Engineer)
 - o In 2011, FHWA gave the approval to use green striping for bike lanes. In 2013, Caltrans received permission to implement this throughout California. However, here in the County, the first green bike lane was just established a few months ago. Given no local data or sample size is available yet to quantify the success of it, staff is not at a point to incorporate this into standards yet.
 - o For now, green lanes will only by be at conflict points and driveways.
 - Current policy: Green paint will be used if it is included in a grant application. We are only using it on a project-by-project basis.
 - o Green paint is six to ten times more expensive than slurry (\$6-\$10 per sq. ft.)
 - Thermoplastic is used as opposed to paint. Maintenance for this will need to be contracted out. Replacement of green lanes is approximately every 7 years.
 - o A color mixed into the slurry is not a possible alternative, since chromaticity is required.
 - Committee member emphasized that the main concern was that the plan was visually noisy.
 Between Howe and Fulton, Fair Oaks is a very intense street. Make the visual cues as smooth and consistent as possible, so riders could better focus on the road.
 - Recent grant applications have included this request, so there should be a steady increase in green lanes around the County.
- Draft Active Transportation Plan
- 311 Photo Geolocation
- SacBAC Vacancy
- SacDOT Associate Planner

8. Future Agenda Items

- Draft Active Transportation Plan Updates
- Active Transportation Program Cycle 6 Project Candidates
- Annual Report from SacBAC to BOS
- 50 Corridor TMA

9. Set Next Meeting Dates

a) Next SacBAC meeting: January 19, 2021

Online: https://zoom.us/j/98729158988?pwd=YkY1T3d3VXpjZ0EydlRabnZpTlYxdz09

Dial-in: +1 669 900 6833 US,,98729158988#,,,,*778340#

- Please ensure this link matches what is sent out in the email invite
- b) Adjourn SacBAC

Action: Motion/Second: Wursten/Comerchero

Yes: Thomas Cassera, Robert Goss, Sue Schooley, Jack Wursten, Dave Comerchero, Pat Perez

No: None **Abstain:** None 7:45 p.m.

50 Corridor TMA

New Programming Presentation

SacBAC January 19, 2022

Cheryl Croshere Executive Director

execdirector@50corridor.com (916) 601-2317

Our Vision

Personalized transportation planning to help you save money and reduce your carbon footprint.

Problems

01 Communities are planned for cars

02 Transit lacks customer service

03 Bicycling is intimidating

04 Ride sharing requires knowing people

Solution

Individualized marketing that meets people where they are and supports their travel behavior change.



Survey



Goal Setting



Information



Incentives

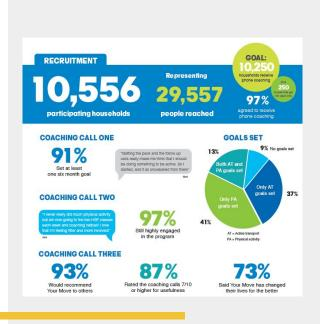


Community

ons by Vectors Market, Gem Designs, Adrien Coguet, Inconspace, and Adiba Tai from the Noun Project, respectively

Individualized Marketing

Europe Western Australia Portland, OR




Individualized Marketing

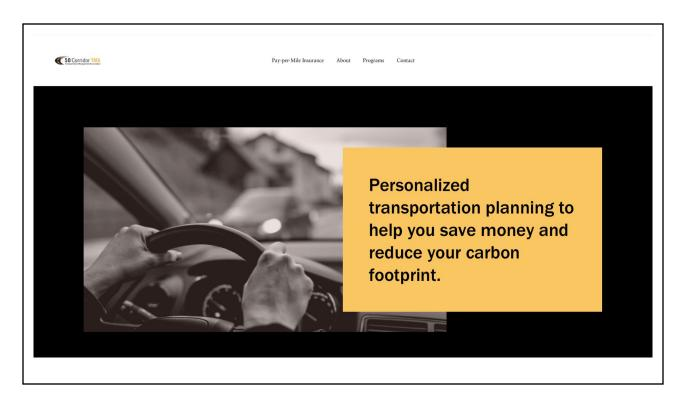
2003 Rancho Cordova Pilot

- 2,600 households contacted
- 1,288 completed trip diaries
- 900 people opted in
- 4% reduction in VMT









Solution

Individualized marketing that meets people where they are and supports their travel behavior change.



Survey



Goal Setting



Information



Incentives



Community

Icons by Vectors Market, Gem Designs, Adrien Coquet, Inconspace, and Adiba Taj from the Noun Project, respectively

How can we help you?	
I'd like to	
Check all that apply.	
Save money. Walk or bike more.	
Walk or tike more. Reduce my carbon footprint.	
Something else.	
USUNIA STATE OF THE STATE OF TH	
How do you get around?	
Think about all the places you went in the last week. How did you get around? Check all that apply, and don't forget about	
short, everyday trips you might make (like taking your kids to school or visiting a friend).	
☐ I drove alone (or with my kids or other dependents in the car).	
☐ I carpooled with a family member, friend, or coworker.	
□ I walked.	
☐ I biked, skated, or scootered.	
☐ I took transit or paratransit.	
☐ I used Uber, Lyft, or a taxi. ☐ Something else.	
□ sometning eise.	
Where do you live?	
You may be eligible for cash incentives.	
Address 1	
Address 2	

Information



- ✓ I am someone that gets the best deal on my vehicle.
 - o I want to save \$500 this year.
 - 1. Pay-per-mile auto insurance.
 - 2. Drive for Waze carpool.
 - 3. Share your vehicle on Getaround.
 - 4. Carpool with friends and family.

Icon by Adrien Coquet from the Noun Project

Information



- ✓ I am someone that rides a bicycle regularly.
 - I want to complete 20 rides this year.
 - 1. Get \$49 for every 10 rides logged.
 - 2. Get your bicycle tuned up for free.
 - 3. Join a community ride.
 - 4. Take a smart cycling class to increase confidence.
 - 5. Guaranteed Ride Home

Icon by Adrien Coquet from the Noun Project

Incentives

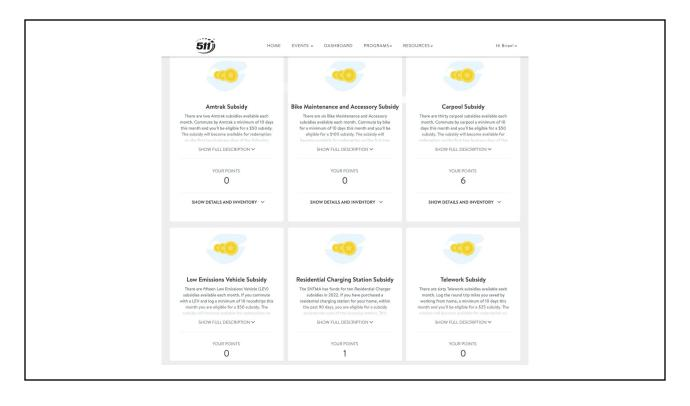


\$49 for every 10 sustainable trips logged.

\$500 towards purchase/lease of a hybrid or electric vehicle.

Log 25 bicycle trips for transportation and be entered to win an e-bike.

Icon by Iconspace from the Noun Project



Community



- Attend a Kings game with your neighbors for the price of a bus fare.
- Join a community bike ride to get to know other cyclists and bikeways in your neighborhood.
- Invite a friend or coworker to carpool.

Icon by Adiba Taj from the Noun Project

\$90,000 County Service Area 10 Benefit Zone 3 (North Vineyard Station Specific Plan Area) Contract Details \$27,600 Highway 50 Corridor and South County Transit Market

Questions?

2021 ANNUAL REPORT TO SACRAMENTO COUNTY BOARD OF SUPERVISORS

February 15, 2022

Committee Members:

Thomas Cassera Jack Wursten

Robert Goss Dave Comerchero

Sue Schooley Pat Perez

Staff: Mikki McDaniel, Senior Planner, SacDOT

Kiara Movido, Student Intern, SacDOT

Sacramento County Bicycle Advisory Committee, Activities 2021

- Committee established in December 2018
- January 20th 2021 Meeting
 - Re-Envision West Arden Complete Streets Plan (Review and Comment)
 - Elverta Road Widening: Dutch Haven to Watt (Review and Comment)
 - Active Transportation Plan Update (Review and Comment)
- March 24th 2021 Meeting
 - Sacramento Parks and Trails Strategic Development Plan (Review and Comment)
 - Greenback Lane Improvements, Orangevale (Action Item)
 - Active Transportation Plan Non-Infrastructure Programs (Review and Comment)
- May 19th 2021 Meeting
 - South Watt Widening Project (Review and Comment)
 - Active Transportation Plan Draft Recommendations (Review and Comment)
 - Slow Streets Update (Informational)

Sacramento County Bicycle Advisory Committee, Activities 2021

▶ July 21st 2021 Meeting

- Implementation of Vehicle Miles Traveled Analysis and Senate Bill 743 (SB 743) (Review and Comment)
- Local Road Safety Plan (Review and Comment)
- Active Transportation Plan Update (Review and Comment)

August 25th 2021 Meeting

- Fair Oaks Bicycle and Pedestrian Mobility Phase 2 (Review & Comment)
- Active Transportation Plan Update (Review & Comment)

September 15th 2021 Meeting

- Capital Corridor SouthEast Connector (Review & Comment)
- FY 2022-23 County Budget Priorities (Action Item)
- Safe Routes to School Consulting Services (Review & Comment)

Sacramento County Bicycle Advisory Committee, Activities 2021

November 3rd 2021 Meeting

- Re-envision West Arden Arcade Plan (Review & Comment)
- Draft Sacramento County Active Transportation Plan (Review & Comment)
- Local Road Safety Plan Memorandum (Informational)
- Smart Cycling Course (Informational)

December 15th 2021 Meeting

- American River Parkway Detours 2022-23 (Review & Comment)
- Hazel Avenue U.S. Highway 50 Interchange Project (Review & Comment)
- Draft Active Transportation Plan Update (Informational)

Sacramento County Active Transportation Plan

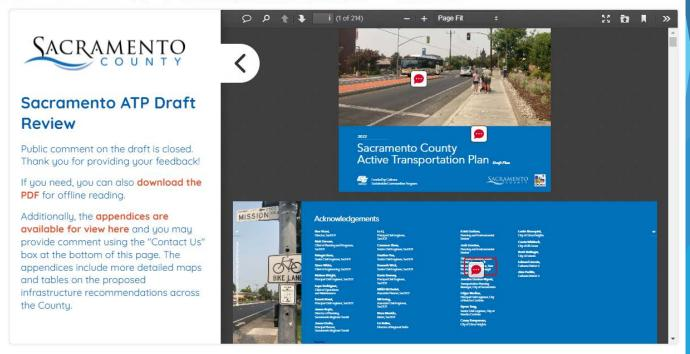
Reviewed and commented on the following:

- Public Engagement Plan
- Safety Analysis
- Non-Infrastructure Programs
- Goals and Objectives
- Prioritization Factors
- Target Communities
- Policy Development Standards
- Driver Awareness Campaigns
- Micromobility Representation

Public Draft Review

Launch in new window 🗹

The Public Draft Plan is ready! Please review the Draft Plan and provide your comments and feedback using the interactive PDF tool below no later than November 14, 2021. If you are unable to use the interactive PDF tool you can <u>download the PDF</u> for offline reading and provide comment using the <u>"Contact Us"</u> box at the bottom of this page, email <u>ActiveTransportationPlan@saccounty.net</u>, or call <u>(916) 875-4769</u>.



WalkBikeSacCounty.net

Thank you!

Sacramento County Bicycle Advisory Committee

Accomplishments



DEPARTMENT OF TRANSPORTATION

Bike Lanes Completed in 2021

STREET	LOCATION	DISTANCE (mi.)	LANE MILES
47th Ave	27th St to Stockton Blvd	2.20	4.40
Hazel Ave	Central to Elm	0.50	1.00
Power Line Rd	Skyking to Serna Dr	1.05	1.05
Metro Air Pkwy	Bayou Rd to 2273' north of Bayou Rd	0.43	0.86
El Camino Ave	Mission Ave to Garfield (minor fill-in, etc)	0.05	0.1
Marconi Ave	Eastern Ave to Walnut Ave (minor fill-in, etc.)	0.05	0.1
Greenback Ln	w/o Hazel Ave to e/o Hazel Ave (eastbound)	0.25	0.50
Robertson Ave	Walnut Ave to Fair Oaks Blvd (mostly near FOB)	0.94	1.88
Kenneth Ave	Central Ave to s/o Oak Ave (Upgrade 0.50 LM to separated bike lane)	0.98	1.96
California Ave	Oak Ave to Palm Ave	0.74	1.48
Elkhorn Blvd	West 2nd St to 2nd St	0.26	0.52
Hazel Ave	Pershing Ave to 460 ft n/o Greenback Ln	0.64	1.28
Saverien Dr	American River Dr to Fair Oaks Blvd	0.43	0.86
Watt Ave	Cottage Ave Dr to El Camino Ave (southbound)	0.50	1.00
	TOTAL	9.02	16.99

47th Avenue Bike Lane Improvements

Bike lane establishment on 47th Ave, from 27th St to Stockton Blvd







Before

After

Hazel Avenue Bike Lane Improvements

Bike lane upgrade on Hazel Ave, from Central Ave to Elm Ave







After

Power Line Road Bike Lane Improvements

Bike lane establishment on Power Line Rd, from Skyking to Serna Dr






Before

After

Metro Air Parkway Bike Lane Improvements

Bike lane upgrade on Metro Air Pkwy, from Bayou Rd to 2273' north of Bayou Rd





Before


After

El Camino Avenue Bike Lane Improvements

Bike Iane upgrade on El Camino Ave, from Mission Ave to Garfield







After

Marconi Avenue Bike Lane Improvements

Bike lane establishment on Marconi Ave, from Eastern Ave to Walnut Ave





Before After

Greenback Lane Bike Lane Improvements

Bike lane establishment on Greenback Ln, from w/o Hazel Ave to e/o Hazel Ave (eastbound)





Before

After

Robertson Avenue Bike Lane Improvements

Bike lane establishment on Robertson Ave, from Walnut Ave to Fair Oaks Blvd





Before

After

Kenneth Avenue Bike Lane Improvements

Bike lane establishment on Kenneth Ave, from Central Ave to south of Oak Ave



Before



After

California Avenue Bike Lane Improvements

Bike lane establishment on California Ave, from Oak Ave to Palm Ave



Before



After

Elkhorn Boulevard Bike Lane Improvements

Bike lane establishment on Elkhorn Blvd, from West 2nd St to 2nd St





Before


After

Hazel Avenue Bike Lane Improvements

Bike lane establishment on Hazel Ave, from Pershing Ave to 460 ft n/o Greenback Ln







After

Saverien Drive Bike Lane Improvements

Bike lane establishment on Saverien Dr, from American River Dr to Fair Oaks Blvd






Before

After

Watt Avenue Bike Lane Improvements

Bike Iane establishment on Watt Ave, from Cottage Ave Dr to El Camino Ave (southbound)





Before

Bicycle Education Programs



The County of Sacramento sponsored 50 Corridor for May Is Bike Month 2021.

Activities:

- Bike Lab Maintenance Sessions & Community Bike Rides held at Stone Creek Park, Vineyard, and Rancho Cordova—which involved a ride with the City Manager
- Free bike tune-up event at Don and Brenda Nottoli Community Park
- Preparations for the SmaRT Ride roll-out
- SMAQMD grant submission for Vineyard mobility hub and electric vanpool
- Giveaway of Safe Cycling Guides and Bike Pins, as well as other Bike Month Prizes



Bicycle Education Programs

The County of Sacramento sponsored Sacramento TMA for May Is Bike Month 2021.

Activities:

- Webinars on Safe Cycling, Taking your Bike on the Bus and Light Rail, and more
- "Inspiring Bicyclist" awards awarded to outstanding cyclists
- T-shirts and bike socks giveaways for employee drawings

May Is Bike Month Total Participants	2,300 people
Actual Miles Logged	476,678.7 mi
Actual Trips Logged	40,223



Thank you!



DEPARTMENT OF TRANSPORTATION